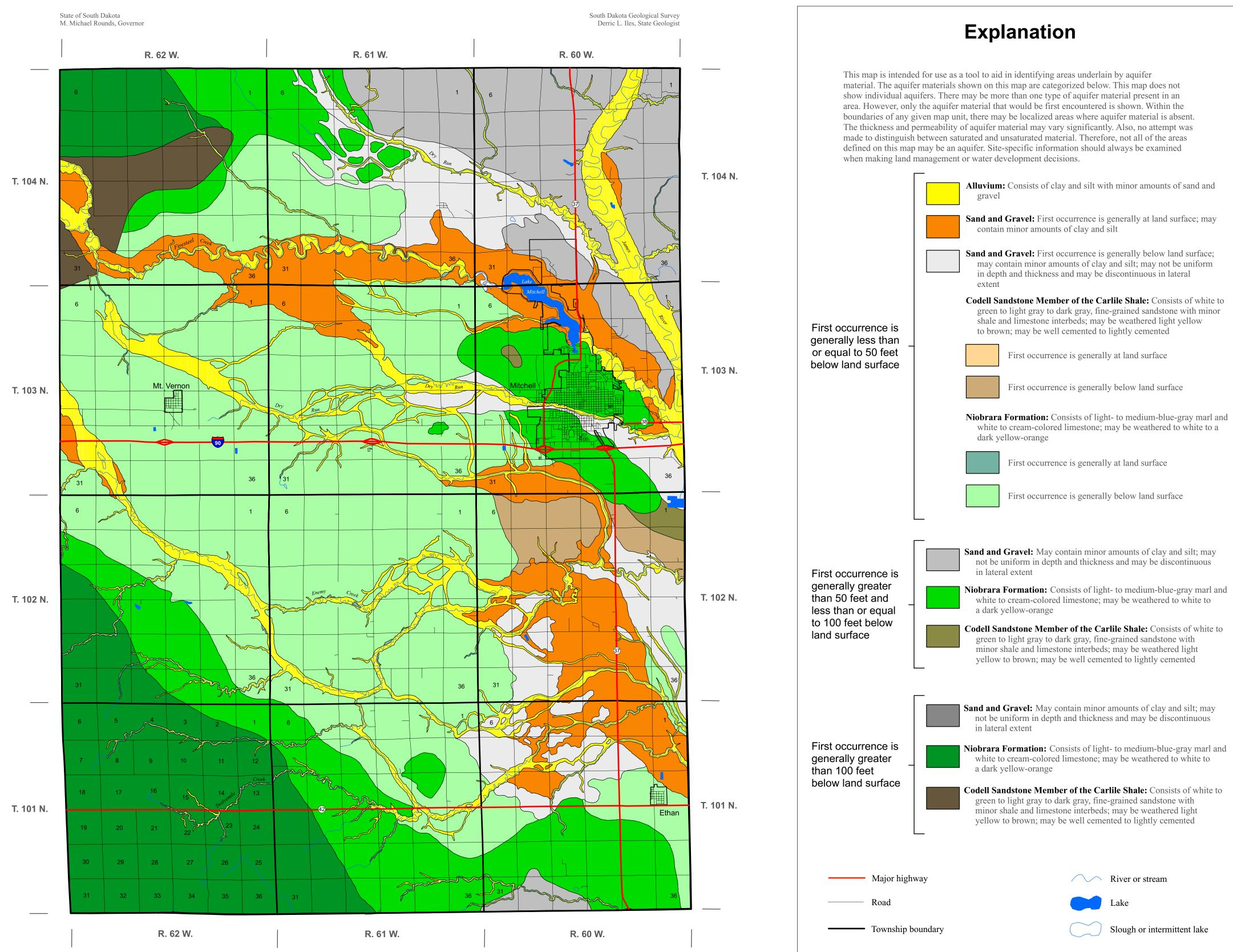
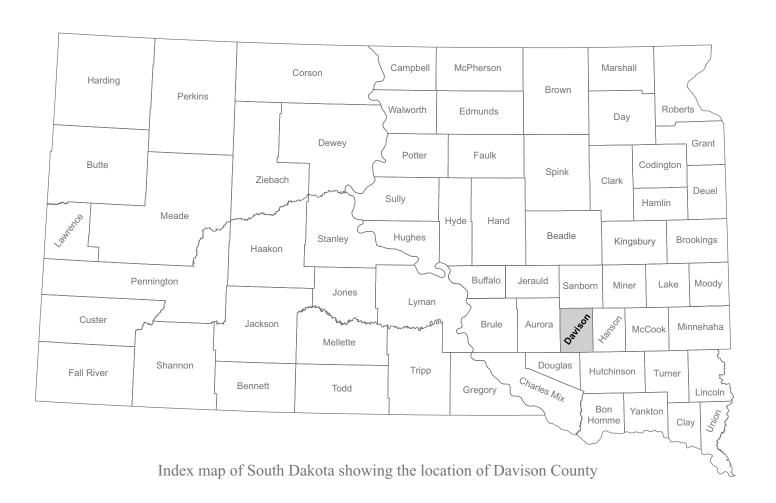
First Occurrence of Aquifer Materials in Davison County, South Dakota

Department of Environment and Natural Resources Division of Financial and Technical Assistance Geological Survey Aquifer Materials Map 16 Layne D. Schulz and Kyle N. Smith, 2004

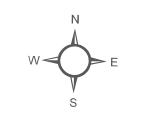


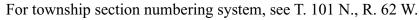


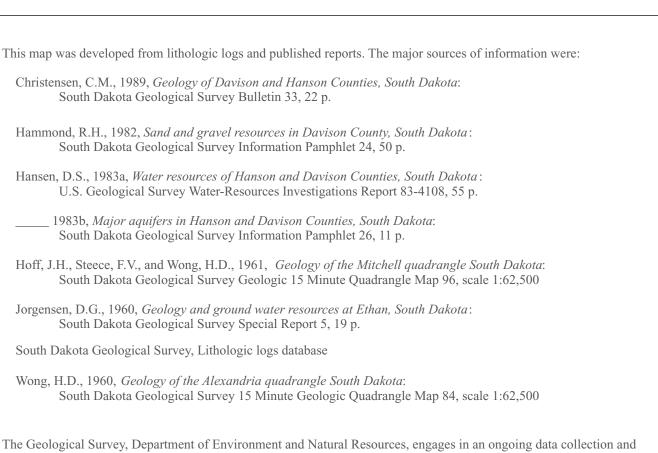




0 1 2 3 4 5 6 Kilometers









interpretation process. An outcome of that process is to reflect those interpretations on maps such as this one. Reasonable efforts have been made to ensure that this map accurately reflects the source data used in its preparation. This map is date specific. As additional data become available, geologic interpretations may be revised and the map may be updated by the Geological Survey. This map should not be enlarged or otherwise used in an attempt to interpret more detail than can be seen at the 1:100,000 scale.

Publication Date: June 9, 2004