

GEOLOGIC MAP OF THE DEADWOOD SOUTH QUADRANGLE, SOUTH DAKOTA





almandite garnets. Hammer is 16 in (40.6 cm) long andparallel to the main axial



followed brecciated iron-stained beds.



1954). Hammer is 16 in (40.6 cm) long.





Publication: June 29, 2001

Second Revision: June 29, 2012




plunging to the right

Fault Contact

Reausaw Slate - Biotite phyllite, garnet schist, quartz-mica schist, and

graphitic slate and schist. Gray, brownish- and reddish-gray, dark-gray, to

black. Laminated to thin-bedded, fissile, very fine grained, carbonaceous. Contains sulfides, iron carbonate, and thin veinlets of milky quartz. Protolith



ACKNOWLEDGEMENTS

Prepared in cooperation with the South Dakota School of Mines and Technology.

Initial compilation of the geology of this quadrangle was underwritten by the South Dakota Governor's Office of Economic Development "Future Fund,"

Homestake Mining Company, Brohm Mining Corporation, Wharf Resources

(U.S.A.) Incorporated, and LAC Minerals Incorporated. The Geological Survey

Quartz veins up to 18 in (46 cm) wide parallel to foliation in schist of the Flag Rock Formation (Xf) along U.S. 14A near the Broken Boot (Olaf Seim) mine. The mine supplied pyrite from the "iron dike" for use in local smelters.